Climate Tools & Data Web Links

Climatological



PRISM Climate Maps Source: PRISM Climate Group, Oregon State University Location: <u>http://www.prism.oregonstate.edu/</u>



Historical Climate Trends Tool Source: Southern Climate Impacts Planning Program (SCIPP) Location: <u>http://www.southernclimate.org/pages/data-tools</u>



Average Monthly Temperature and Precipitation Tool Source: Southern Climate Impacts Planning Program (SCIPP) Location: <u>http://www.southernclimate.org/pages/data-tools</u>



Southern U.S. Drought Tool Source: Southern Climate Impacts Planning Program (SCIPP) Location: <u>http://www.southernclimate.org/pages/data-tools</u>



Global Climate Dashboard Source: National Oceanic and Atmospheric Administration (NOAA) Location: http://www.climate.gov/







Drought Risk Atlas

Source: National Drought Mitigation Center (NDMC) Location: http://droughtatlas.unl.edu/

Oklahoma Long Term-Averages and Extremes

Source: Oklahoma Climatological Survey (OCS) Location: http://climate.ok.gov/index.php/climate/category/oklahoma_sout h-central_u.s



Texas Climate Data Source: Office of the State Climatologist, Texas Location: http://climatexas.tamu.edu/

Source: Louisiana Office of State Climatology Location: http://www.losc.lsu.edu/index.html



Automated Surface Observing System (ASOS) Source: National Weather Service (NWS) Location: http://www.nws.noaa.gov/asos/



Cooperative (COOP) Observer Program Source: National Weather Service (NWS) Location: http://www.nws.noaa.gov/om/coop/



Climate Training Workshop - 2014



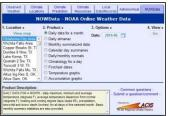
New Mexico Climate Data Source: New Mexico Climate Center

Location: http://weather.nmsu.edu/

Louisiana Climate Data



Community Collaborative Rain, Hail & Snow Network (Cocorahs) Source: Cocorahs Location: http://www.cocorahs.org/



NOWData (Weather Observations) Source: National Oceanic and Atmospheric Administration (NOAA) Location: http://www.weather.gov/ \rightarrow click on area of interest to get to local Weather Forecast Office \rightarrow click on *Climate* tab



Applied Climate Information System (ACIS) Source: NOAA Regional Climate Centers Location: http://scacis.rcc-acis.org/

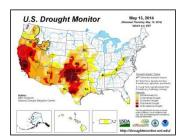


SURGEDAT Storm Surge Climatology

Source: Southern Climate Impacts Planning Program

Location: http://www.southernclimate.org/pages/data-tools

Monitoring




U.S. Drought Monitor Source: National Drought Mitigation Center (NDMC) Location: http://droughtmonitor.unl.edu/



NIDIS Drought Portal Source: National Integrated Drought Information System Location: <u>www.drought.gov</u>








Heat Index Chart Source: National Weather Service (NWS) Location: <u>http://www.nws.noaa.gov/os/heat/index.shtml</u>

Temperature (*F) Caim 40 35 30 25 20 15 10 5 0 -5 -10 -15 -20 -25 -30	
	-35 -40 -45
5 36 31 25 19 13 7 1 -5 -11 -16 -22 -28 -34 -40 -46	42 -57 -63
10 34 27 21 15 9 3 -4 -10 -16 -22 -28 -35 -41 -47 -53	-59 -66 -72
15 32 25 19 13 6 0 -7 -13 -19 -26 -32 -39 -45 -51 -58	
20 30 24 17 11 4 -2 -9 -15 -22 -29 -35 -42 -48 -55 -61	48 -74 -81
25 29 23 16 9 3 -4 -11 -17 -24 -31 -37 -44 -51 -58 -64	-71 -78 -84
30 28 22 15 8 1 -5 -12 -19 -26 -33 -39 -46 -53 -60 -67	-73 -80 -87
35 28 21 14 7 0 -7 -14 -21 -27 -34 -41 -48 -55 -42 -69	-76 -82 -89
40 27 20 13 6 -1 -8 -15 -22 -29 -36 -43 -50 -57 -64 -71	-78 -84 -91
45 26 19 12 5 -2 -9 -16 -23 -10 -17 -44 -51 -58 -45 -72	-79 -86 -93
50 25 19 12 4 -3 -10 -17 -24 -31 -38 -45 -52 -60 -67 -74	-81 -88 -95
55 25 18 11 4 -0 -01 -08 -25 -02 -09 -46 -54 -61 -68 -75	42 -89 -97
60 25 17 10 1 -1 -11 -19 -26 -11 -40 -48 -55 -62 -69 -76	-84 -91 -98
55 25 18 11 4 -3 -11 -18 -25 -32 -39 -46 -54 -61 -68 -75	

Wind Chill Chart Source: National Weather Service Location: <u>http://www.nws.noaa.gov/os/windchill/index.shtml</u>



Oklahoma Weather Observations Source: Oklahoma Mesonet Location: <u>https://www.mesonet.org/</u>



Burning Index (Fire Conditions) Source: Oklahoma Mesonet Location: https://www.mesonet.org/index.php/agriculture/map/range_fores t/fire_danger/burning_index1



River Forecast Center Products Source: National Weather Service (NWS) Location: <u>http://water.weather.gov/ahps/rfc/rfc.php</u>


Forecasting & <u>Planning</u>




Sperry-Piltz Ice Accumulation (SPIA) Index Source: Sidney Sperry and Steven Piltz Location: http://www.spia-index.com/







Climate Prediction Center Outlooks Source: National Weather Service (NWS) Location: <u>http://www.cpc.ncep.noaa.gov/</u>



El Nino Southern Oscillation Forecast

Source: International Research Institute for Climate and Society and NWS Climate Prediction Center Location: <u>http://iri.columbia.edu/our-</u> <u>expertise/climate/forecasts/enso/</u>



SouthWRAP Tool (Wildfire Risk Assessment Portal) Source: Southern Group of State Foresters Location: <u>http://www.southernwildfirerisk.com/</u>



